11.520:A Workshop on Geographical Information Systems 1.188: Urban Planning and Social Science Laboratory

Data Creation and Editing

Based in part on notes by Prof. Joseph Ferreira and Michael Flaxman

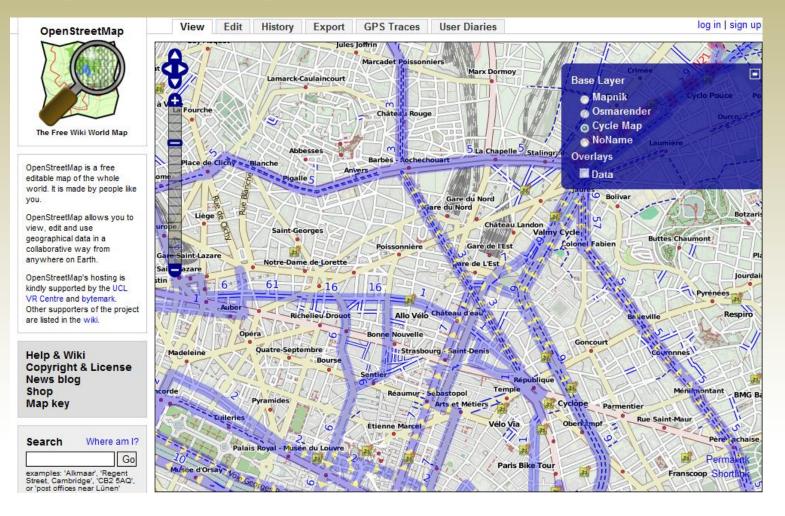
Lulu Xue | Nov. 3, 2010

Overview

- The intention of today's lecture
 - Part 1: Retrieving and creating GIS data from non-spatial data
 - Part 2: Editing GIS data
- Part 1: Now we have been exposed to several kinds of data sources:
 - Spatial data: shapefiles, coverage, satellite imagery
 - Attribute information: .dbf, .mdb
- Are these the only options we have?

An example: Open street map

<u>open street map</u>



Geospatial data in a broader sense

Less accurate &more conceptual Mental maps

Place names

Addresses

Imagery

XY coordinates (or Z, or Time)

Data formats

More precise

Data collection 1: collecting data in the field

• Mini-Course:

DUSP Field Data Collection Module (Dan Sheehan) 2:00 – 4:00 PM, November 9\16\18\23





Digital footprints

Data collection 1: collecting data in the field

• How to get the (x, y) coordinates to show up in ArcGIS?

	w <u>B</u> ookmarks <u>Insert</u> <u>Selection</u> <u>T</u> o		<u> </u>							
🖻 🔒 i	😂 š 🖻 🛍 🗙 🗠 🗠 🔤	🖞 Editor Toolbar		🖉 🧔 🧟	⊐ <mark>}~</mark> №?					
	x	Grap <u>h</u> s 🕨 🕨				2				
<i>G</i> Layers										
==	bizlist 👘 🦓 An								Tools	s 🙁
		Add XY Data								Θ
ſ	Attributes of bizlist	Add Route Events								53
	-	🔋 ArcCatalog							1	
	AV_ADD		AV_ZIP	AV_STATUS			X	Y	<u>^</u>	O
		My <u>P</u> laces	02141	M	65		234746.159871	902321.318314		1 . 1
	550 MASSACHUSETTS AVENUE	Online Services	02139	M	100		232689.126758	901644.565782		
	100 CAMBRIDGESIDE PLACE	Online Services	02141	М	65	R	234746.159871	902321.318314		
	30 JFK STREET	Macros	02138	М	52		230983.534464	902117.765635		
- 10	12 BOW STREET	<u></u>	2138	М	100	R	231611.629989	902406.745422		0
	1675 MASSACHUSETTS AVENU	<u>C</u> ustomize	02138	М	100	L	231278.746503	903582.152169	=	
	52 JFK STREET	Extensions	02138	M	52		230983.534464	902117.765635		×Y
	31 SMITH PLACE	-	02138	М	61	L	223678.015153	909102.927509		4
	111 MOUNT AUBURN STREET	<u>S</u> tyles	02138	М	100	L	231060.610193	902560.396862		2
	6 PLYMPTON STREET	Options	02138	М	100	R	231523.84683	902490.770394		Ð
	2269 MASSACHUSETTS AVENUL		02138	М	80	L	220904.662325	910799.231697		
	2269 MASSACHUSETTS AVENUE	CAMBRIDG MA	02138	М	80	L	220904.662325	910799.231697		
	2269 MASSACHUSETTS AVENUE	CAMBRIDG MA	02138	М	80	L	220904.662325	910799.231697		
	2211 MASSACHUSETTS AVENUE	CAMBRIDG MA	02140	M	100	L	230781.416535	904797.053752		
	333 LONGWOOD AVENUE	CAMBRIDG MA	02138	M	67		232420.257211	898687.054026		
	99 MOUNT AUBURN	CAMBRIDG MA	02138	M	81	L	231121.728392	902531.498223		
	84 MASSACHUSETTS AVENUE	CAMBRIDG MA	02139	M	100	R	233393.846646	901036.837678		
	2211 MASSACHUSETTS AVENUE	CAMBRIDG MA	02133	M	100	L	230781.416535	904797.053752		
	186 HAMPSHIRE STREET	CAMBRIDG MA	02139	M	100	-	232927.280876	902533.659589		
			02133	- m	100	ix	202021.200010	000447 705005	-	
	•								•	
	ll la l									

Data collection 1: collecting data in the field


🍓 Untitled - ArcMap - ArcInfo		_ 0 ×
<u>File E</u> dit <u>V</u> iew <u>B</u> ookmarks <u>Insert</u> <u>S</u> election <u>T</u> o	ools <u>W</u> indow <u>H</u> elp	
D 🛎 🖬 🚭 % 🖻 🛍 X 🗠 🗠 🖣	Þ 📃 🛃 🔊 🖬 🕨 🕨	k ?
	A table containing X and Y coordinate data can be added to the map as a layer Choose a table from the map or browse for another table: Image: bizIist Image: bizIist Specify the fields for the X and Y coordinates: Image: bizIist	Y_SIDE X Y 234746.159871 902321.318314 232689.126758 901644.565782 234746.159871 902321.318314
30 JFK STREET 12 BOW STREET 1675 MASSACHUSETTS AVENUE 52 JFK STREET 31 SMITH PLACE 111 MOUNT AUBURN STREET 6 PLYMPTON STREET 2269 MASSACHUSETTS AVENUE 2269 MASSACHUSETTS AVENUE 2269 MASSACHUSETTS AVENUE 2269 MASSACHUSETTS AVENUE 2211 MASSACHUSETTS AVENUE 333 LONGWOOD AVENUE 99 MOUNT AUBURN	Y Field: Y Coordinate System of Input Coordinates Description: Unknown Coordinate System	230983.534464 902117.765635 231611.629989 902406.745422 231278.746503 903582.152169 230983.534464 902117.765635 223678.015153 909102.927509 231060.610193 902560.396862 231523.84683 90240.770394 220904.662325 910799.231697 220904.662325 910799.231697 230781.416535 904797.053752 232420.257211 898687.054026 231121.728392 902531.498223
84 MASSACHUSETTS AVENUE 2211 MASSACHUSETTS AVENUE 186 HAMPSHIRE STREET 0.00 VFK STREET Record: 14 1 1	Show Details Edit Warn me if the resulting layer will have restricted functionality	233393.846646 901036.837678 230781.416535 904797.053752 232927.280876 902533.659589 III ► Options ▼
Display Source Selection Favorites Ind Drawing - A - C	OK Cancel lex Search Results © □ + 2 = □ Arial	<u>· · · ·</u> · · ·

Adds a new map layer based on XY events from a table

220673.453 912201.738 Unknown Units

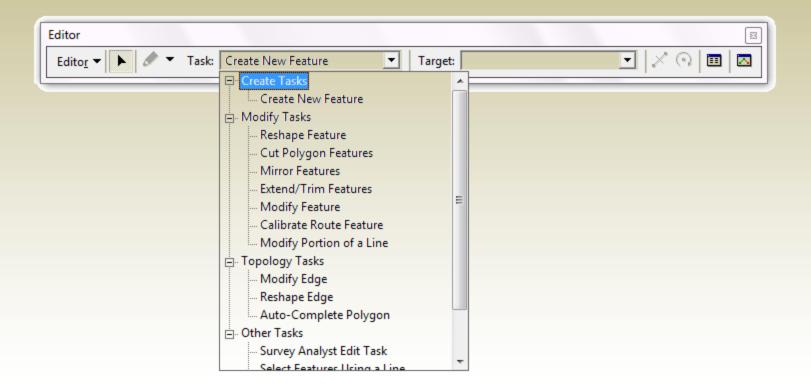
Data collection 2: Digitizing Data

- There are several ways to digitize new features.
 - Digitizing a hard copy of a map on a digitizing board
 - Digitizing "on screen" or "heads up" over an image
 - Using automated digitization.



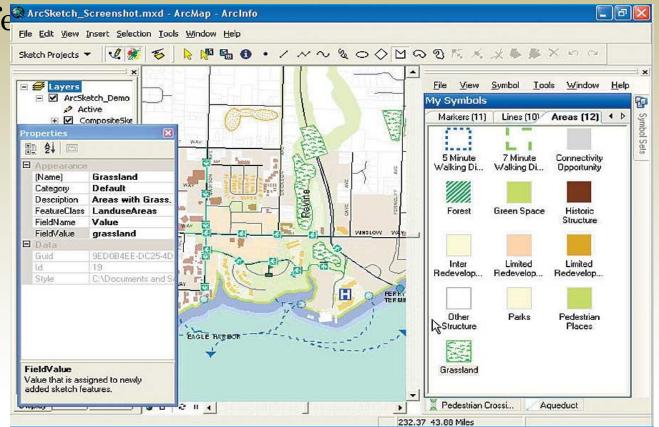
Heads-up Digitizing (Arc Edit)

• To enable the Editor toolbar in ArcMap, you need to have an existing feature class to edit



Heads-up Digitizing (ArcSketch)

• An add-on for ArcGIS that provides you with sketch tools to conceptualize and draw your map



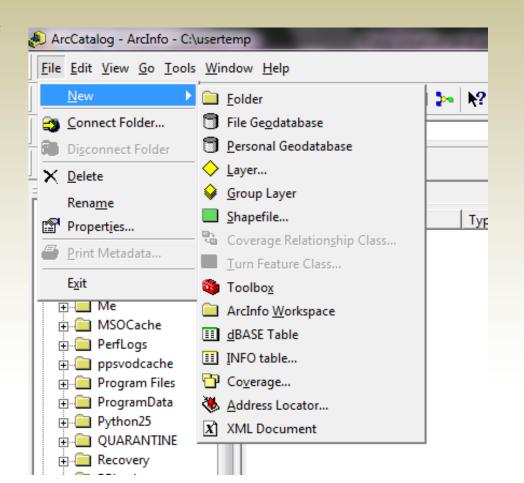
Free download available at ESRI website

http://www.esri.com/software/arcgis/extensions/arcsketch/index.html

Case 1: Digitizing Projected images

Demonstrate the use of ArcEdit to create a new shapefile of polygons via "heads-up" digitizing

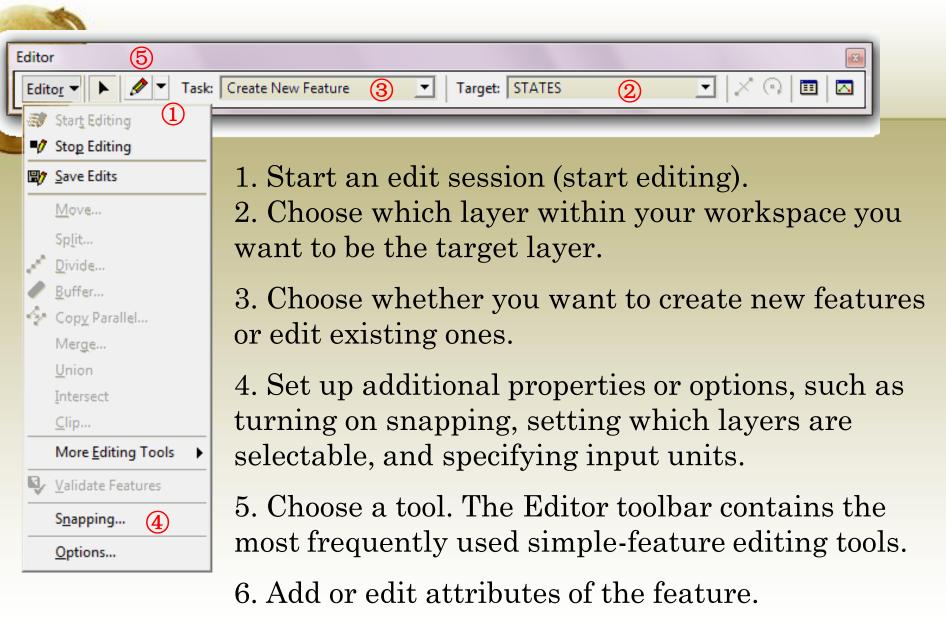
- Projected image
- Unprojected image
- Create an empty shapefile in ArcCatalog
- Navigate to a writeable directory and choose File\New\Shapefile



Case 1: Digitizing Projected images

- Specify polygon features
- Specify WGS 1984 Auxiliary coordinate
- Save the empty shapefile with a name such as **newpolys.shp**
- Add basemap (ArcGIS world layer) and empty newpolys
 . shp to ArcGIS

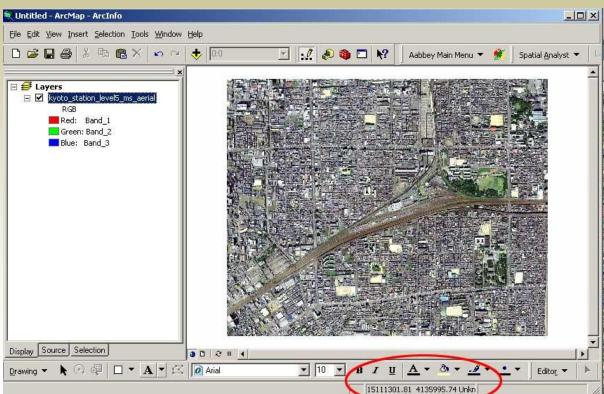
Create New Shapefile		8	X		
Name:	newpolys				
Feature Type:	Polygon		•		
Spatial Reference					
Description:			_		
Geographic Coordin Name: GCS_WGS	ate System: _1984_Major_Auxiliary_Sphere		*		
•		Þ	Ŧ		
Show Details		Edit			
 Coordinates will contain M values. Used to store route data. Coordinates will contain Z values. Used to store 3D data. 					
	ОК	Can	icel		



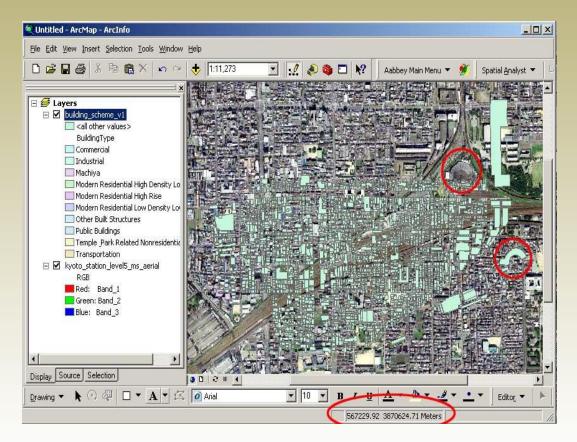
7. Save edits and stop editing.

Case 2: Digitizing Unprojected images

- Before digitizing: check the coordination system of your image map.
- 1. Scanned map datasets don't normally contain spatial reference information.
- 2. Satellite imageries don't align properly with other data you may have



Case 2: Digitizing Unprojected images

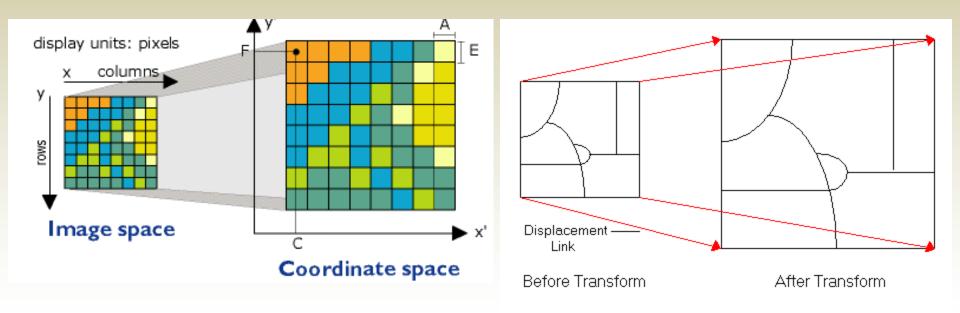


Now we have a valid coordinate system, but our image is clearly pretty far from being correctly registered.

Georeferencing

Georeferencing align, or georeference **raster datasets**.

Spatial adjustment transform, rubber-sheet, and edge-match **vector features**.



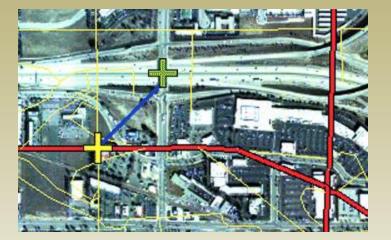
Georeferencing

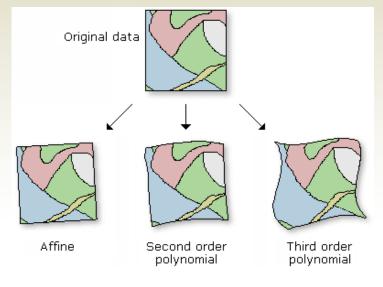
1. Add the raster dataset that you want to align with your projected data in ArcMap.

2. Add control points that link known raster dataset positions to known positions in map coordinates (the order matters!).

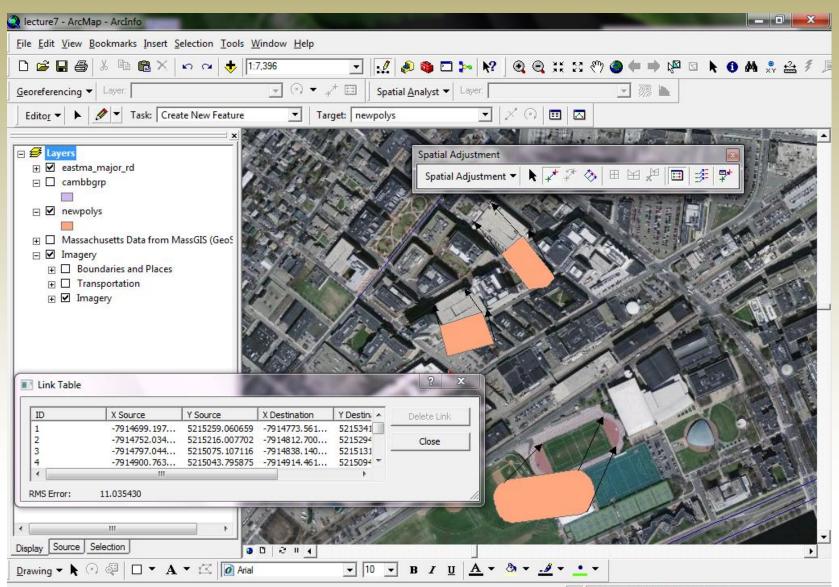
3. Save the georeferencing information when you're satisfied with the alignment.

4. Optionally, permanently transform the raster dataset.





An example of spatial adjustment



7014960 452 5214022 25 Materia

Geospatial data in a broader sense

Less accurate &more conceptual Mental maps

Place names

Addresses

Imagery

XY coordinates (or Z, or Time)

Data formats

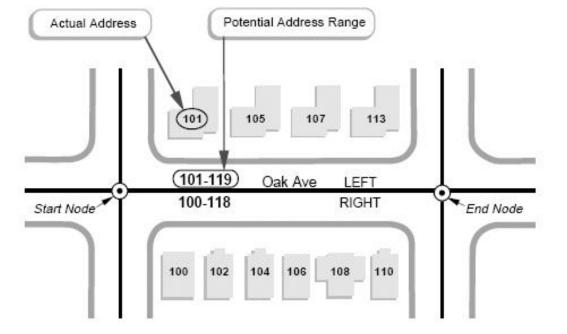
More precise

Geocoding

- **Geocoding** is the process of finding associated geographic coordinates (often expressed as latitude and longitude) from other geographic data
- Geocoding typically uses *Interpolation* as a method to find the location information about an address.
 - E.g., if the address along one side of a block range from 1 to 199, then address Number = 66 is about one-third of the way along that side of the block.

Geocoding

- Data needed for geocoding:
 - A list of addresses saved as a database or a text file
 - Street centerlines with street names and address ranges one both sides of streets.



• Limitations?

Online Geocoding

- Sometimes you just need to find one or a few addresses and mark them on a map.
- ArcGIS online World Geocoding (free webservice)

오 오 ;:: :: : : : : : : : : : : : : : : :	🐴 📩 🚔 🐔		
dia Find	ahel 🛛 🔀		
Features Places Addresses Route Locations	Find		
Droose an address locator:	Stop		
Alaria 🖃 🚅	NewSearch		
Sirect or Intersection: 150 Linden Ave NE			
Zone: 30306			
	- 🥨 -		
Diptione Show Standardization			
Logoster	Cancel		

• Googlecode

http://gmaps-samples.googlecode.com/svn/trunk/geocoder/singlegeocode.html

Geospatial data in a broader sense

Less accurate &more conceptual Mental maps

Place names

Addresses

Imagery

XY coordinates (or Z, or Time)

Data formats

More precise

Look up place names in Gazetteer

- A place name—One or more keywords that can be used to search for a place (e.g., a country, city, river, or any geographic feature).
- A description of the place—A statement clearly identifying the place.

• • • ;	:: :: (*) 🎱 🖛 🗰 📭 🛯 🕨 有 ,	• 🗠 🐔
🐴 Find	Find	? ×
Features Places A	Addresses Route Locations	Find
Service:	World Gazetteer ESRI	Stop
Place Name:	<u>MII</u>	New Search
Place Type:		-
Candidates:	20 -	_ 🙈
Search:	Full Extent	┙│
		Cancel

Geospatial data in a broader sense

Less accurate &more conceptual Mental maps

Place names

Addresses

Imagery

XY coordinates (or Z, or Time)

Data formats

More precise

Conceptual (or mental) maps

TagMaps: The aim of <u>TagMaps</u> is to provide a mental map of the city by using the photos and tags uploaded by photographers on the Flickr image sharing website.

